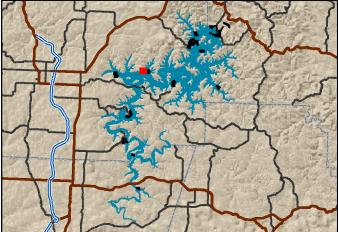


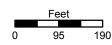


ALPINE-FUTURE





UPDATED MASTER PLAN BEAVER LAKE




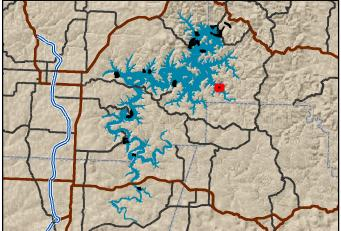




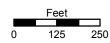


BIG CLIFTY





UPDATED MASTER PLAN BEAVER LAKE



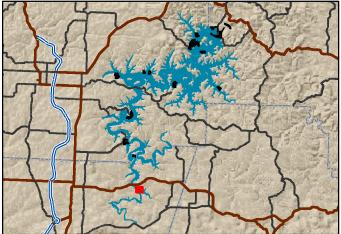




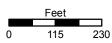


BLUE SPRINGS





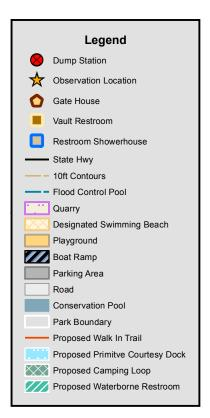
UPDATED MASTER PLAN BEAVER LAKE

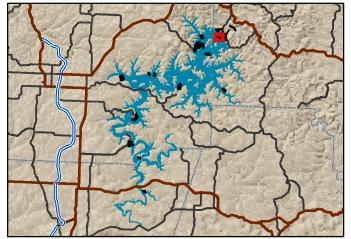






DAM SITE (Island)





UPDATED MASTER PLAN BEAVER LAKE

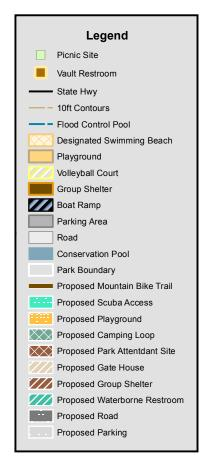


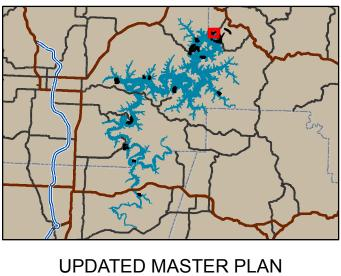







DAM SITE (North Bluffs)





Imagery Date: 2012

BEAVER LAKE




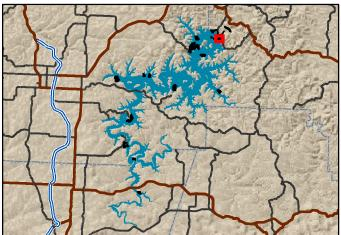






DAM SITE (Overlook)





UPDATED MASTER PLAN BEAVER LAKE

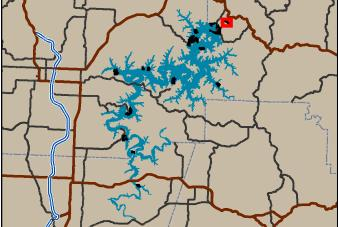






DAM SITE (Parker Bottoms)





UPDATED MASTER PLAN BEAVER LAKE



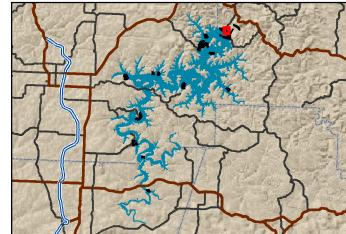




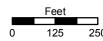


DAM SITE (Peninsula)





UPDATED MASTER PLAN BEAVER LAKE

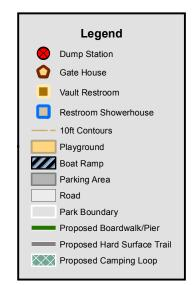


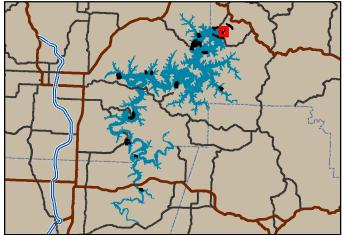







DAM SITE (Riverview)





UPDATED MASTER PLAN BEAVER LAKE



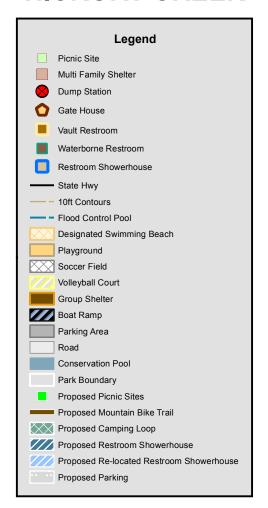


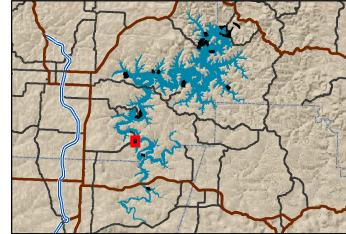






HICKORY CREEK





UPDATED MASTER PLAN BEAVER LAKE

Imagery Date: 2012

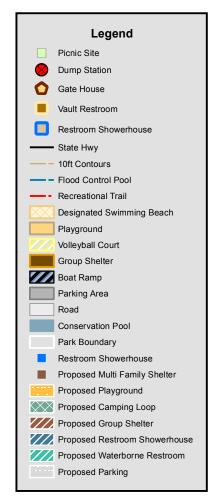


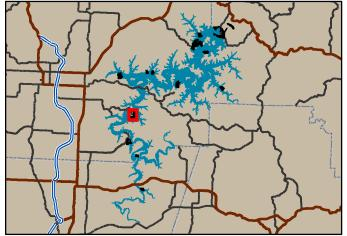
US ARMY CORPS
OF ENGINEERS
Little Rock District
Beaver Lake



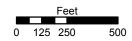


HORSESHOE BEND



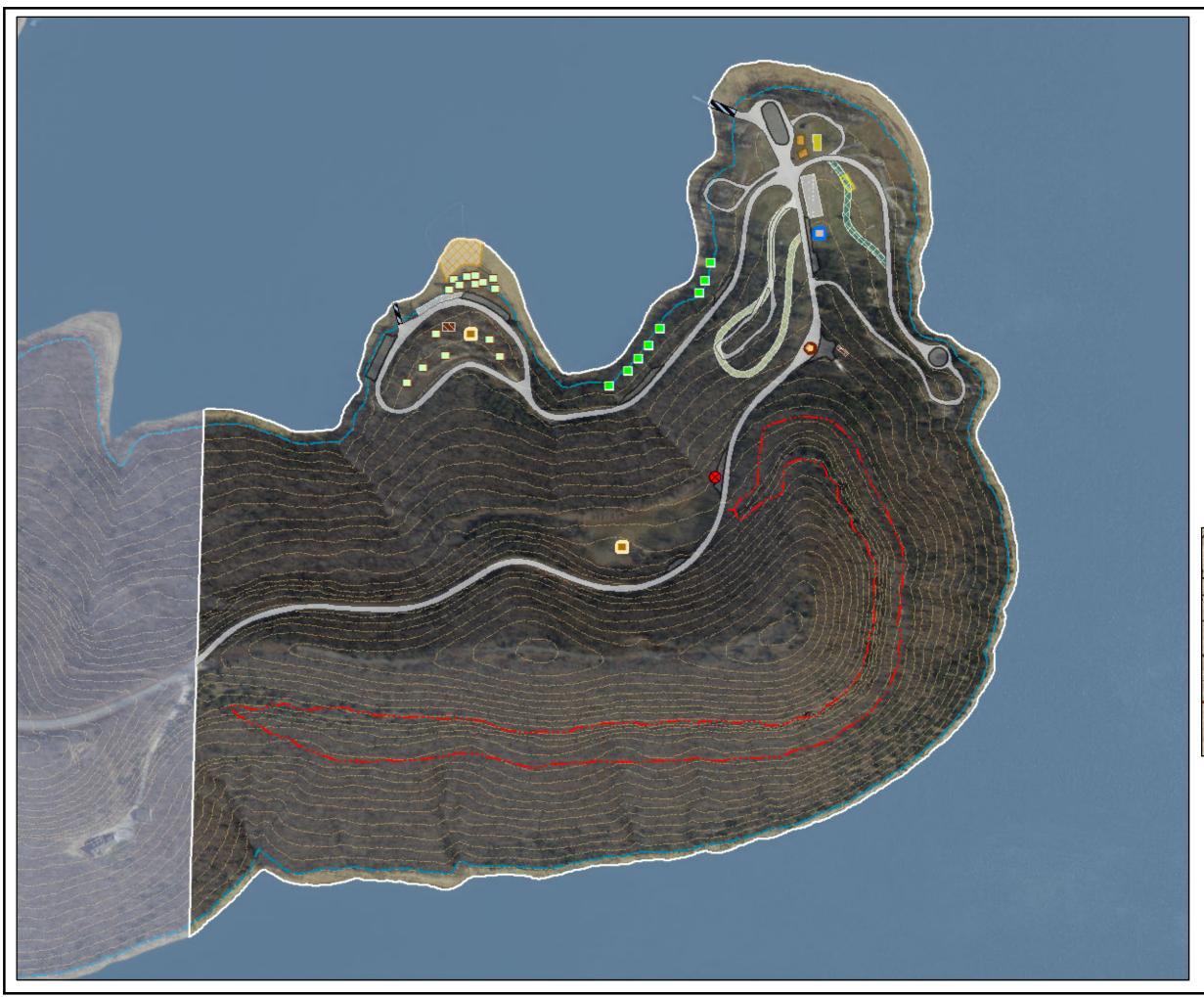


UPDATED MASTER PLAN BEAVER LAKE

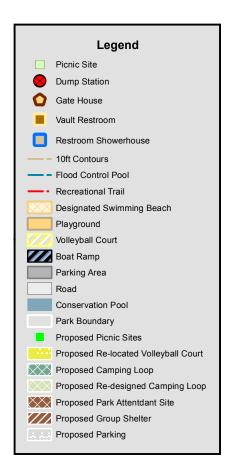


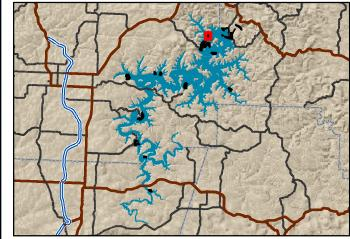




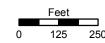


INDIAN CREEK





UPDATED MASTER PLAN BEAVER LAKE

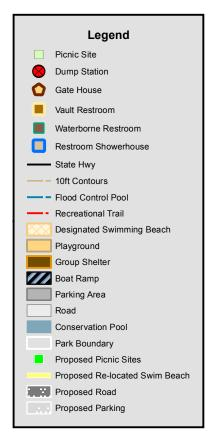


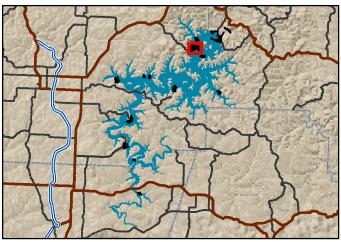






LOST BRIDGE (North)





UPDATED MASTER PLAN BEAVER LAKE

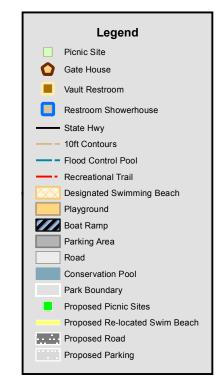


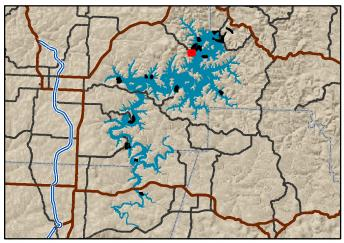




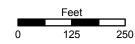


LOST BRIDGE (South)





UPDATED MASTER PLAN BEAVER LAKE

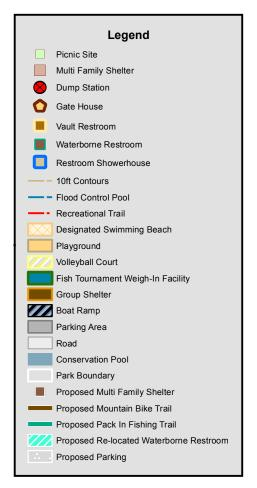


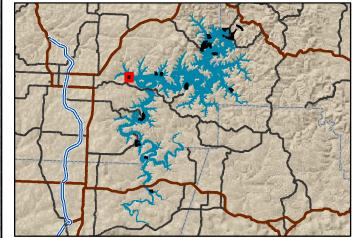






PRAIRIE CREEK





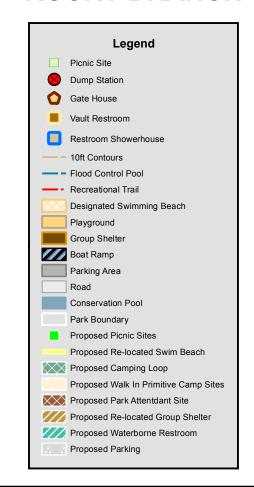
UPDATED MASTER PLAN BEAVER LAKE

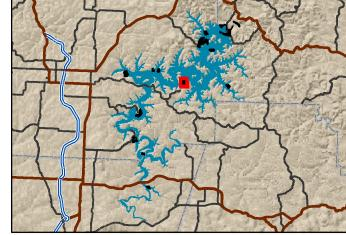




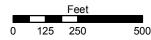


ROCKY BRANCH





UPDATED MASTER PLAN BEAVER LAKE

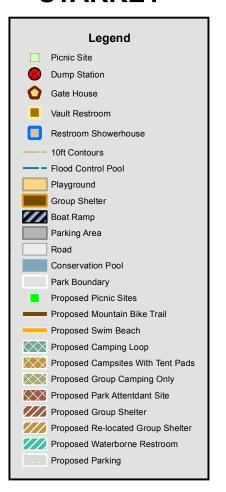


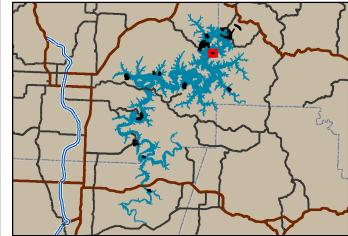






STARKEY





UPDATED MASTER PLAN BEAVER LAKE



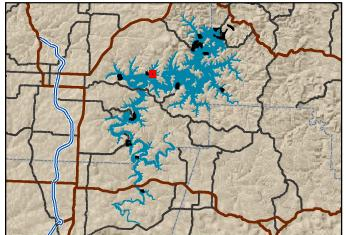




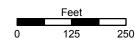


VENTRIS





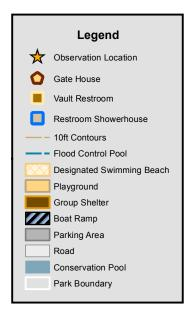
UPDATED MASTER PLAN BEAVER LAKE

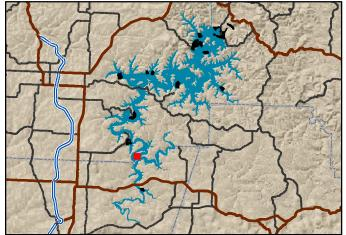






WAR EAGLE





UPDATED MASTER PLAN BEAVER LAKE





